

ASX Announcement

ASX Code: DME

27 January 2015

ACTIVITIES REPORT FOR DECEMBER QUARTER, 2014

HIGHLIGHTS

- Special Mining Lease application for Sigatoka Iron Sand Project under preparation
- Favourable Environmental Impact Assessment Report

Corporate:

• \$871,565 cash position as at 31 December 2014

MARCH 2015 QUARTER – PLANNED ACTIVITIES

- Sigatoka scoping study ongoing
- Sigatoka land access agreements being negotiated

Dome Gold Mines Limited ("Dome" or "the Company") (ASX: DME) is pleased to report on activities at its heavy mineral iron sand, copper and gold projects in Fiji for the period ended 31 December 2014.

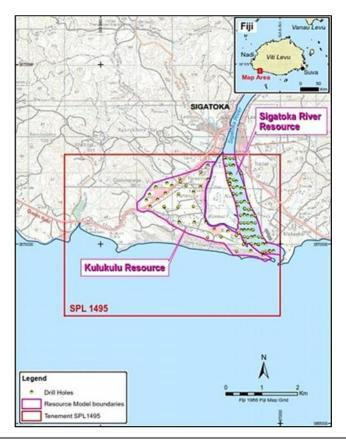
During the Quarter the company announced a Maiden JORC 2012 Resource Estimate for its 100%owned Sigatoka Iron Sand Project, located on the main island of Viti Levu, Fiji (see Figure 1). The project is held under Special Prospecting Licence (SPL) 1495 by Dome's subsidiary Magma Mines Ltd.

A Maiden Resource Estimate of 131.6 million tonnes includes Indicated Mineral Resources of 25 million tonnes @11.6% Heavy Minerals ("HM") at Sigatoka River, and Inferred Mineral Resources of 100.7 Mt @ 17% HM at the onshore Kulukulu prospect and 5.9 million tonnes @ 11% HM at Sigatoka River¹.

The Resource consists of detrital magnetite and other heavy minerals in a coastal sand deposit. In addition to magnetite concentrate, non-magnetic heavy mineral concentrate and sand and gravel suitable for industrial or land reclamation uses are expected to be produced during processing.

¹See Dome ASX release dated 10 October 2014, '131.6MT Maiden Resource Estimate for Dome's Sigatoka Iron Sand Project'





JORC Classification	ZONE	VOLUME (m3)	DENSITY (g/cm3)	TONNES (t)	HM TONNES (t)	MAG1 TONNES (t)	%HM % Feed in t			38micron- 1mm Sand	-38micron	Average MAGSUS	%MAG1 in Feed	%V in MAG1	%TiO2 in MAG1	%Fe in MAG1		n %Al2O3 in MAG1		%S in MAG1
Indicated	Lower Fine Sand [ZONE 1]	10,455,000	1.8	18,819,000	2,176,686	344,765	11.6	15.8 8.	10.5	73.1			1.8	0.35	6.6			6 3.1	8 0.06	0.9
lindicated	Jpper Coarse Sand [ZONE 2]		1.8					19.7 17.		58.3			1.5	0.36	6.6					
	Subtotal	14,071,875	1.8	25,329,375	2,926,581	443,648	11.6	16.8 11.	13.0	69.3	6.7	16.0	1.8	0.35	6.6	56.	6 4.	5 3.7	7 0.06	5 O.
Inferred	Lower Fine Sand [ZONE 1]	2,547,188	1.8	4,584,938	488,976	75,814	10.7	15.7 10.	13.1	68.6		12.9	1.7	0.36	6.6	56.	9 4.	4 3.1	7 0.06	1
	Jpper Coarse Sand [ZONE 2]	749,063	1.8	1,348,313	145,771	15,437	10.8	19.9 21.	20.9	53.5			1.1	0.36	6.6	57.	4 4.	3 3.0	8 0.07	0.
	Subtotal	3,296,250	1.8	5,933,250	634,747	91,251	10.7	16.6 12.	14.9	65.2	7.1	12.6	1.5	0.36	6.6	57.	0 4.	4 3.7	7 0.06	i 0,
										· · · · · · · · · · · · · · · · · · ·										
	TOTAL	17,368,125	1.8	31,262,625				16.8 11.3	13.4	68.5	6.8		1.7	0.4	6.6	56.7	4.5	3.7	0.1	0.
	TOTAL					UKULU IN	FERRED	RESOUF	CE ESTI	MATE S	UMMA	RIES	1.7	1						
JORC Classification	20NF	VOL	UME D	ENSITY	KUL	UKULU IN HM		RESOUF %HM is		MATE S	UMMA		45micro	Avera		1AG1 5	%Fe in 9		0.1 %SiO2 in MAG1	%AI20
	20NF	VOL (n	UME D 13) (1	ENSITY g/cm3)	KUL	UKULU IN HM	FERRED MAG1	RESOUF %HM in Feed 14 13.	CE ESTI %HM in Sand	MATE S +4mm Sand	UMMA	RIES 45micron -	-45micro	n Avera MAGS	ige %N	AG1 5 Feed 1	%Fe in 9	STiO2 in	%SiO2 in	%AI20
JORC Classification	ZONE	VOL (n NE 1] 26,50	UME D 13) (1 3,750	ENSITY g/cm3) Tr 1.8		UKULU IN HM TONNES (t)	FERRED MAG1 TONNES (1	RESOUF %HM in Feed 14 13	CE ESTI %HM in Sand	MATE S +4mm Sand 0 4.2	UMMA 1 - 4mm Sand	RIES 45micron - 1mm Sand	- 45micro 6	n Avera MAGS	ige %N SUS in F	1AG1 9 Feed 1	%Fe in MAG1	TiO2 in MAG1 6.5 6.5	%SiO2 in MAG1	%AI20
Classification	ZONE Lower Fine Sands [ZO	VOL (n NE 1] 26,50 NE 2] 23,97	UME D 13) (1 3,750 2,500	ENSITY g/cm3) Tr 1.8	KUL DNNES (t) , 47,706,750	UKULU IN HM TONNES (t) 6,482,038	FERRED MAG1 TONNES (1 1,371,50	RESOUR %HM in Feed 44 13. 34 21.	CE ESTI %HM in Sand 5 17.0 24.4	MATE S +4mm Sand 0 4.2 3.3	UMMA 1 - 4mm Sand 9.4	RIES 45micron - 1mm Sand 79.6	-45micro 6 4	Avera MAGS	ige %N SUS in F 19.4	AG1 5 Feed 1	%Fe in 9 MAG1 53.8	MAG1 6.5	%SiO2 in MAG1 7.7	%AI20 in MAC

The cut-off grade used is 8% HM.

Mag 1 represents magnetic minerals captured at 300 Gauss.

Figure 1 - Sigatoka River and Kulukulu resource area and estimates

On 3 December 2014 Dome received an Environmental Impact Assessment report prepared by independent environmental specialists, Corerega Environment Consultants. This important document will form part of the Special Mining Lease (SML) application which is under preparation. The report concluded that "The proposed mining, dredging and mineral extraction development project is likely to have significant economic benefits to the local area, the region and the Country of Fiji and local

DOME GOLD MINES LTD ABN 49 151 996 566

Level 7, 71 Macquarie Street Sydney NSW 2000 Australia

GPO Box 1759 Sydney NSW 2001 Australia

T +61 2 8203 5620 F +61 2 9241 2013

E info@domegoldmines.com.au

W www.domegoldmines.com.au



residents are likely to benefit from the increase in productivity of land, river and marine environment and through job opportunities".

The submission of the SML application will be an important milestone for the Sigatoka Iron Sand Project and will be a primary focus for Dome during the first quarter of 2015.

EXPLORATION

Nasivi Delta Iron Sand Project (SPL1454), Fiji

Although the Company is focusing its effort on the Mining Lease application for Sigatoka, planning to prepare for the deep water drilling campaign at the Nasivi-Yaqara iron sands project is also taking place. It is proposed that the deep water testing system that will be used at Sigatoka can also complete testing at Nasivi-Yaqara.

Ono Island Project (SPL1451)

Although no exploration was conducted on the Ono Island epithermal gold-silver project during the Quarter the Company did obtain a quote to conduct an Induced Polarisation geophysical survey over the high sulphidation epithermal gold-silver system that has been geologically mapped on the island (see Figure 2). This program is expected to be conducted in conjunction with the IP and magnetometer survey proposed for the Nadrau Project (SPL1452).

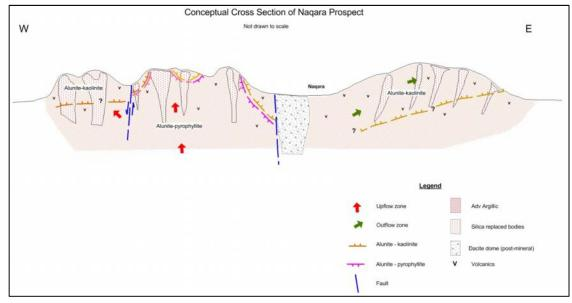


Figure 2 - Conceptual cross section of the high sulphidation epithermal system mapped on Ono Island

Nadrau Project (SPL1452)

Dome announced in July that it had discovered outcropping copper mineralisation during exploration field work at the Wainivau Prospect, part of the Nadrau Porphyry Copper-Gold Project on Fiji's main island of Viti Levu. Dome found copper minerals (malachite and chalcopyrite) in veinlets in outcropping

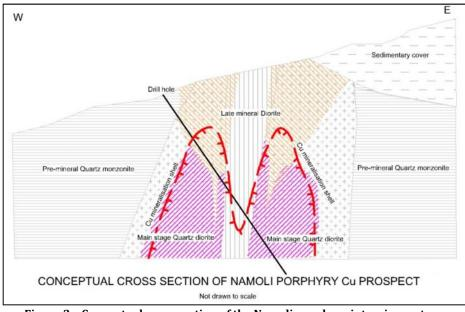
Level 7, 71 Macquarie Street Sydney NSW 2000 Australia GPO Box 1759 Sydney NSW 2001 Australia T +61 2 8203 5620 F +61 2 9241 2013

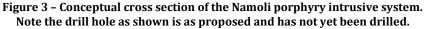
03 5620 E info@domegoldmines.com.au 41 2013 W www.domegoldmines.com.au



porphyry intrusive rocks, associated with magnetite and pyrite, typical of the roof of a mineralised porphyry system.

The Company has obtained quotes to undertake three dimensional Induced Polarisation and magnetometer surveys over two porphyry copper-gold prospects, namely the Namoli Prospect and the Wainivau Prospect (see Figures 3 & 4). The objective of this work is to provide subsurface data on the intrusive systems whose interpretation will assist with targeting of exploration diamond drill holes. This work is being delayed until April 2015 given that the wet season commenced in December in Fiji.





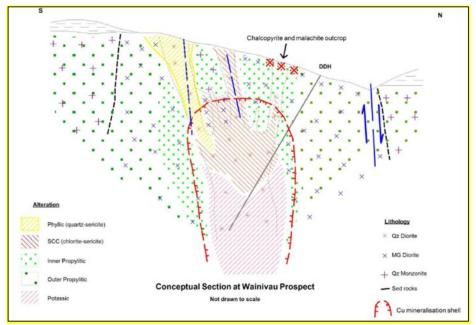


Figure 4 – Wainivau porphyry system conceptual cross section. Note the drill hole as shown is as proposed and has not yet been drilled.

DOME GOLD MINES LTD ABN 49 151 996 566 Level 7, 71 Macquarie Street Sydney NSW 2000 Australia GPO Box 1759 Sydney NSW 2001 Australia T +61 2 8203 5620 F +61 2 9241 2013

1 2013 W www.domegoldmines.com.au

E info@domegoldmines.com.au



Exploration Plans – March Quarter 2015

As most of the March guarter falls within the seasonal wet period in Fiji, field activities will be limited and attention will be focussed on the Special Mining Lease application.

CORPORATE

Share Placements

Subsequent to the end of the quarter, the Company reached agreement to place 515,000 new fully paid ordinary shares for a total consideration of \$154,500 and 769,230 new fully paid ordinary shares for a total consideration of \$199,999.80 from professional and sophisticated investors.

Cash position

As at 31 December 2014, Dome held \$871,565 in cash.

For further information about Dome and its projects, please refer to the Company's website [www.domegoldmines.com.au] or contact the Company at (02) 8203 5620.

M clerdy

hief Executive Officer

COMPETENT PERSON'S STATEMENT:

The information in this report that relates to Exploration Results is based on information compiled by John McCarthy, who is Chief Executive Officer of the Company. Mr McCarthy is a geologist who is a Member of the Australasian Institute of Mining and Metallurgy and has sufficient experience which is relevant to the style of mineralisation and type of deposits under consideration and to the activities which he is undertaking to qualify as a Competent Person as defined in the 2012 Edition of the 'Australasian Code for Reporting of Exploration Results, Mineral Resources and Ore Reserves'. Mr McCarthy indirectly holds shares in the Company and consents to the inclusion in this report of the matters based on his information in the form and context in which it appears.

ABOUT DOME

Dome is an Australian mining company which listed on the ASX on 22 October 2013. The Company is focussed on gold, copper and mineral sands in Fiji, where it holds four highly prospective exploration tenements. The Company's objective is to become a major force in the mining industry of Fiji by the discovery and development of mineral resources within its Fijian tenements.

On 25 August 25 2014 Dome shareholders approved the merger of Dome with Magma Mines Ltd, owner of the Sigatoka project and this is now the Company's flagship project in Fiji. Sigatoka is a mineral sand project containing abundant heavy metals including magnetite. Drilling to establish a resource estimate for the project is partially completed with commencement of production at Sigatoka by conventional dredging and wet processing within two years.

DOME GOLD MINES LTD ABN 49 151 996 566

Level 7, 71 Macquarie Street Sydney NSW 2000 Australia

GPO Box 1759 Sydney NSW 2001 Australia

T +61 2 8203 5620 **F** +61 2 9241 2013

E info@domegoldmines.com.au

W www.domegoldmines.com.au



SPL 1495

Sigatoka Iron Sand

Our other projects are the Nasivi-Yaqara Delta heavy mineral sand project, the Kadavu epithermal gold project, which bears similarities to the Emperor Gold Mine at Vatukoula, and Nadrau porphyry copper-gold project, which may be like that at the nearby Namosi Project.

Dome's Board and Management team has a high level of experience in Fiji, and Dome has been actively exploring in Fiji since 2008.

Tenement	Location	Holder	Area (Ha)	Expiry Date	Interest %	
SPL 1451	Kadavu Island Group	Dome Mines Ltd	4,440	22/08/2016	100	
SPL 1452	Central Viti Levu	Dome Mines Ltd	42,570	26/08/2016	100	
SPL 1454	Nasivi-Yaqara Deltas	Dome Mines Ltd	12,510	22/08/2016	100	

Magma Mines Ltd

2,522

13/02/2015

100

DOME MINES LTD TENEMENT SCHEDULE

DOME GOLD MINES LTD ABN 49 151 996 566

Level 7, 71 Macquarie Street Sydney NSW 2000 Australia

GPO Box 1759 Sydney NSW 2001 Australia

T +61 2 8203 5620 F +61 2 9241 2013

E info@domegoldmines.com.au W www.domegoldmines.com.au